

What is GIS?

AL – the GIS guy



Who am I?



Who are you?

What are we going talk about today?



Geography

"Geo" = Earth

study of the

earth



and Where things are

What is GIS?

Geographic

nformation

Systems

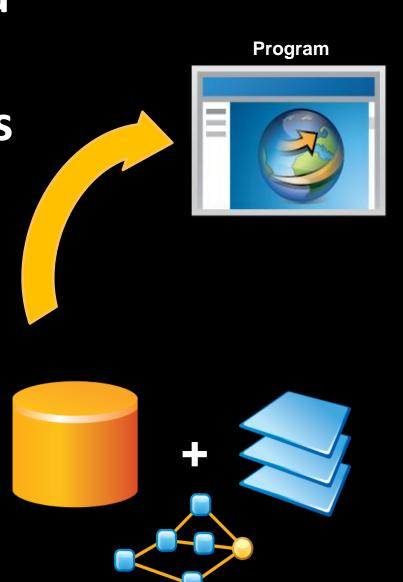






Computer systems and programs that help answer questions

help answer questions about the world...

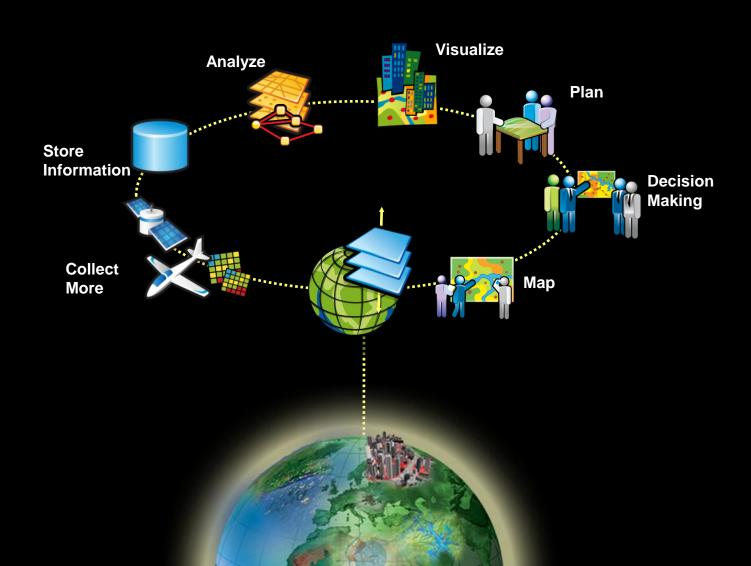


GIS

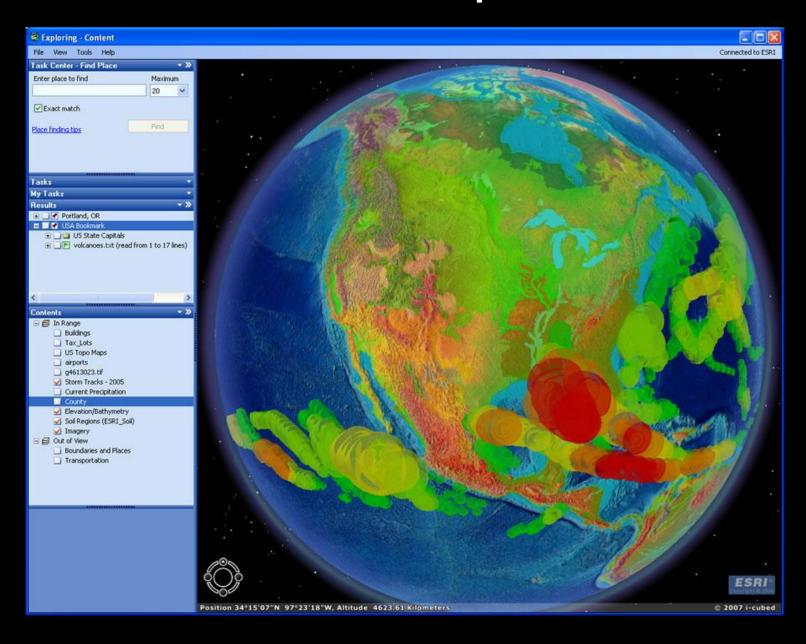
try to model
things on the
Earth



Use a process to build these models



Free GIS software - ArcGIS Explorer



What can

We do

with GIS?

make maps!



Maps and charts

Transportation Map Paris



State Atlas Michigan

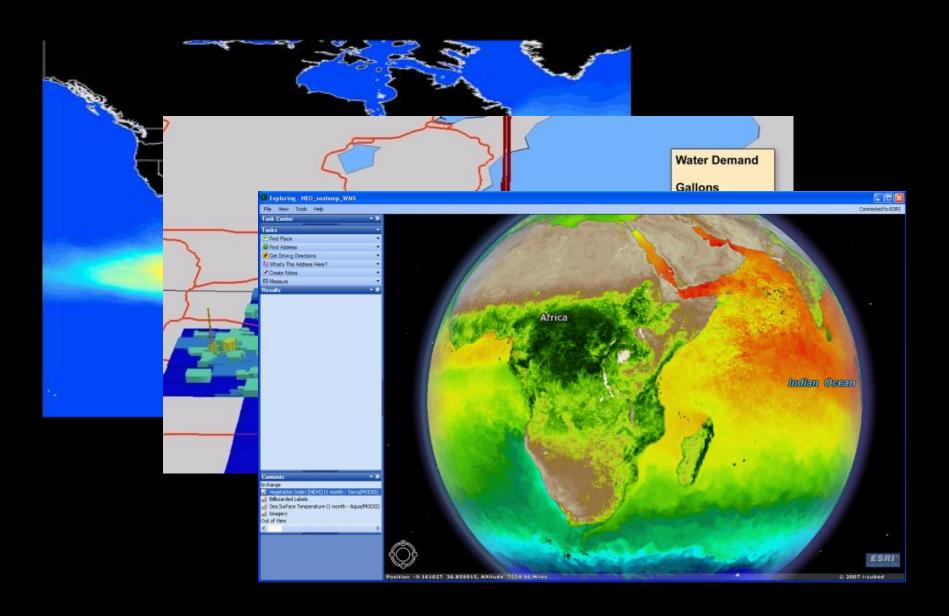


Aeronautical Charts

NGA



Navigation Chart USA



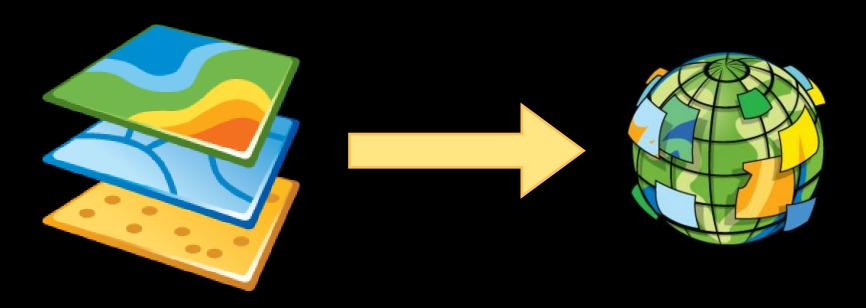
cool maps...

What else can a GIS do?

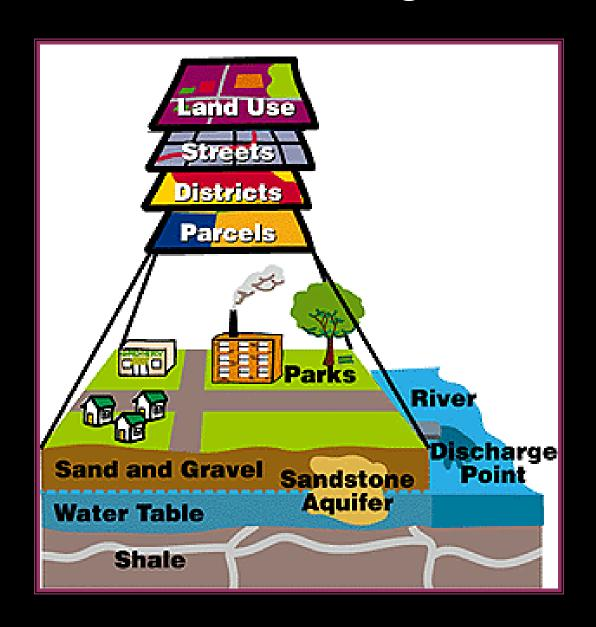
put important

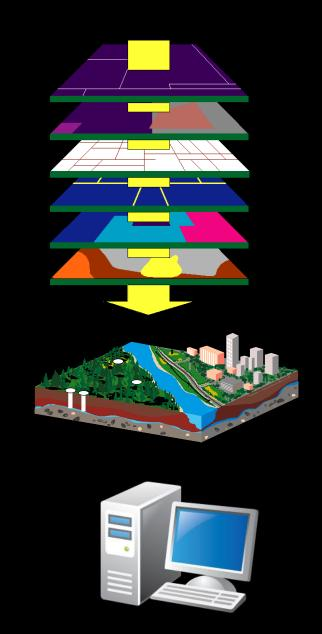
information

on maps...



information = things in the real-world

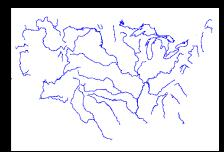




information is organized into layers

ArcExplorer-Java for Education File Edit View


Rivers




ArcExplorer-Java Edition for Education -- Window #1 - /ESRI/AEJEE/Data/us_hd.axl | Arcexplorer-Java Edition for Education -- Window #1 - /ESRI/AEJEE/Data/us_hd.axl | Arcexplorer-Java Edition for Education -- Window #1 - /ESRI/AEJEE/Data/us_hd.axl | Arcexplorer-Java Edition for Education -- Window #1 - /ESRI/AEJEE/Data/us_hd.axl | Arcexplorer-Java Edition for Education -- Window #1 - /ESRI/AEJEE/Data/us_hd.axl | Arcexplorer-Java Edition for Education -- Window #1 - /ESRI/AEJEE/Data/us_hd.axl | Arcexplorer-Java Edition for Education -- Window #1 - /ESRI/AEJEE/Data/us_hd.axl | Arcexplorer-Java Edition for Education -- Window #1 - /ESRI/AEJEE/Data/us_hd.axl | Arcexplorer-Java Edition for Education -- Window #1 - /ESRI/AEJEE/Data/us_hd.axl | Arcexplorer-Java Edition for Education -- Window #1 - /ESRI/AEJEE/Data/us_hd.axl | Arcexplorer-Java Edition for Education -- Window #1 - /ESRI/AEJEE/Data/us_hd.axl | Arcexplorer-Java Edition for Education -- Window #1 - /ESRI/AEJEE/Data/us_hd.axl | Arcexplorer-Java Edition for Education -- Window #1 - /ESRI/AEJEE/Data/us_hd.axl | Arcexplorer-Java Edition for Education -- Window #1 - /ESRI/AEJEE/Data/us_hd.axl | Arcexplorer-Java Edition for Education -- Window #1 - /ESRI/AEJEE/Data/us_hd.axl | Arcexplorer-Java Edition for Education -- Window #1 - /ESRI/AEJEE/Data/us_hd.axl | Arcexplorer-Java Edition for Education -- Window #1 - /ESRI/AEJEE/Data/us_hd.axl | Arcexplorer-Java Edition for Education -- Window #1 - /ESRI/AEJEE/Data/us_hd.axl | Arcexplorer-Java Edition for Education -- Window #1 - /ESRI/AEJEE/Data/us_hd.axl | Arcexplorer-Java Edition for Education -- Window #1 - /ESRI/AEJEE/Data/us_hd.axl | Arcexplorer-Java Edition for Education -- Window #1 - /ESRI/AEJEE/Data/us_hd.axl | Arcexplorer-Java Edition for Education -- Window #1 - /ESRI/AEJEE/Data/us_hd.axl | Arcexplorer-Java Edition for Education -- Window #1 - /ESRI/AEJEE/Data/us_hd.axl | Arcexplorer-Java Edition for Education -- Window #1 - /ESRI/AEJEE/Data/us_hd.axl | Arcexplorer-Java Edition for Education -- Window #1 -

Tools Window Help

Cities



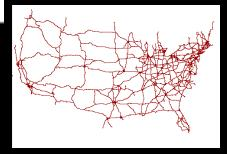
Lakes



States



Roads



What else can a GIS do?

answer questions!



Where is the closest Chuck E Cheese?

Where was the last earth quake?

The population of people in the United States?



Here's my question...

How do I get to your School?

Many ways to use GIS in the real-world!



Energy Forecasting



Agricultural Efficiency



Carbon Management



Aviation Safety



Homeland Security



Community Growth



Disaster Management



Public Health



Coastal Management



Invasive Species



Water Management



Air Quality

What else can a GIS do?

Help us plan

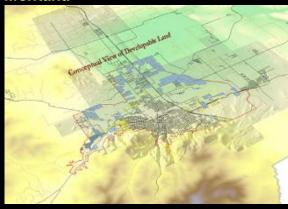




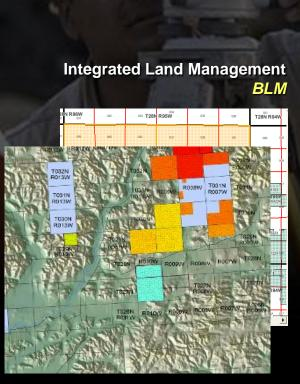
Virtual City Bangkok



Land Use Suitability *Montana*



Manage the land

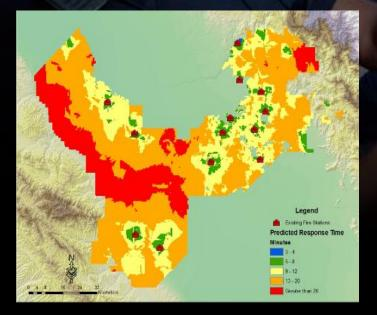


Native Land Selection Alaska

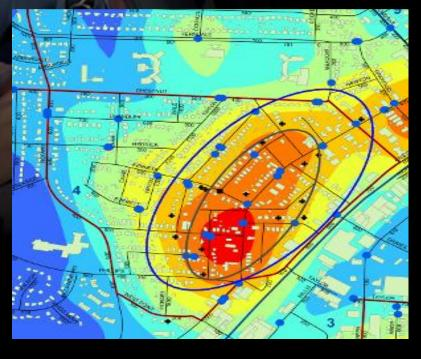


Increase public safety & help law enforcement


Fire Response California



Crime Analysis *Texas*



Help manage natural disasters

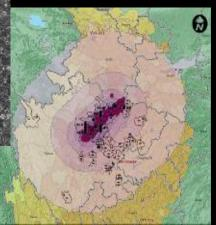


Wenchuan Earthquake *China*






Floods Simulation Houston



Manage electricity, water, phone...





Highways Bedfordshire, UK



Model transportation

Real Time Traffic Korea



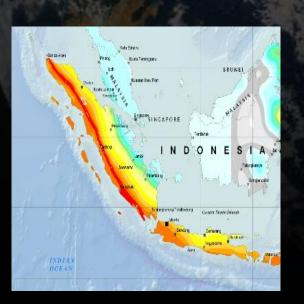
Ride Share Kansas



Transit Analysis *Jamaica*



Earth science & water resources

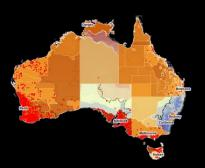


Seismic Hazards *Indonesia*

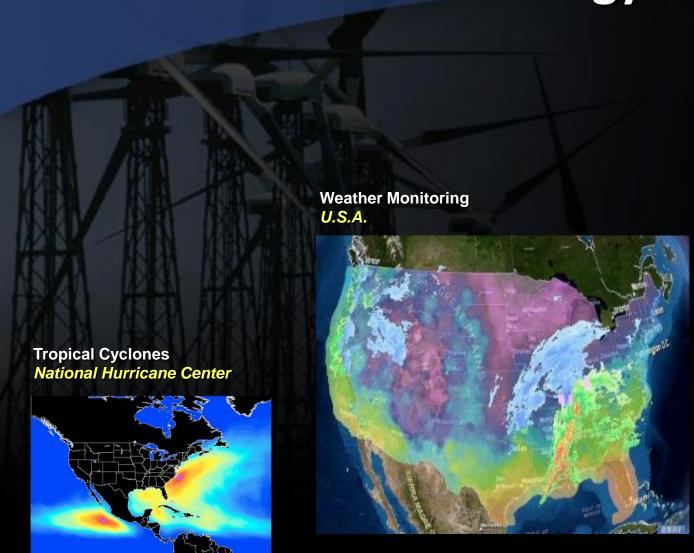


Flood Risk Portugal

Online Soil Information *Australia*



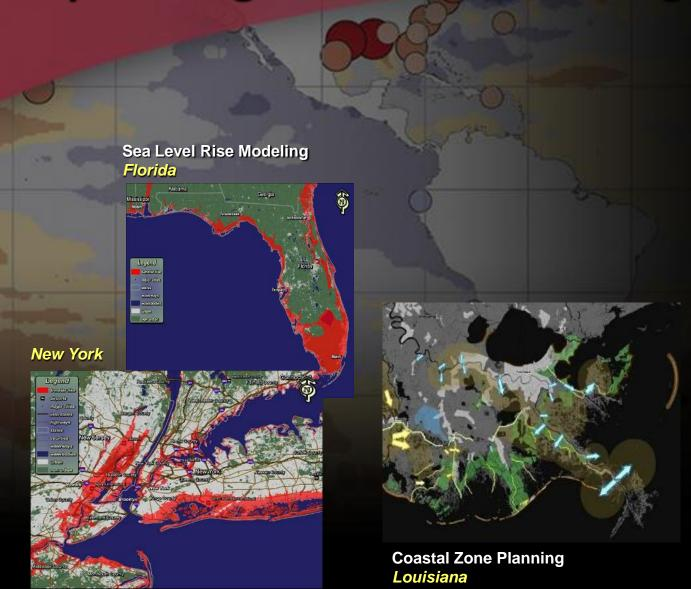
Monitor climate and energy



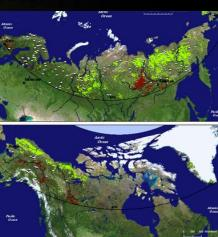
Wind Generation Potential *U.S.A.*



Impact of global climate change



Vegetation Trends Arctic



Protect our country



Geographical Security Kingdom of Bahrain



Global Surveillance



kids can use GIS in the

real-world too

Find & collect field information



Geo-caching

www.geocaching.com







GPS – Where am I?

Global
Positioning
System

Latitude: 40 N

Longitude: 110 W



Who uses GPS?













Use GIS & GPS for fun too!





You can use GIS and GPS too!



GIS is for thinkers!

Use it to answer questions...

Think about a topic or a place

Ask a question about it

Make a map

Perform analyses

Ask a new question





Your turn!

1) Use ArcExplorer to find Los Angeles

2) Find your school



3) Drive/Fly to Disneyland

4) Find out what has changed over time?

Pop Quiz

- 1. What is your favorite part of GIS?
- 2. What does "Geo" stand for?
- 3. What can you do with GIS?

Use it every day!

GIS is for:

Mapping

Decision making

Planning our future

